Operation Mangatawai Kaimanawa Forest Park Central North Island NZ

Peter Zimmer
Group Support Officer
LandSAR NZ

New Zealand Land Search And Rescue Incorporated



Te Reo Greeting

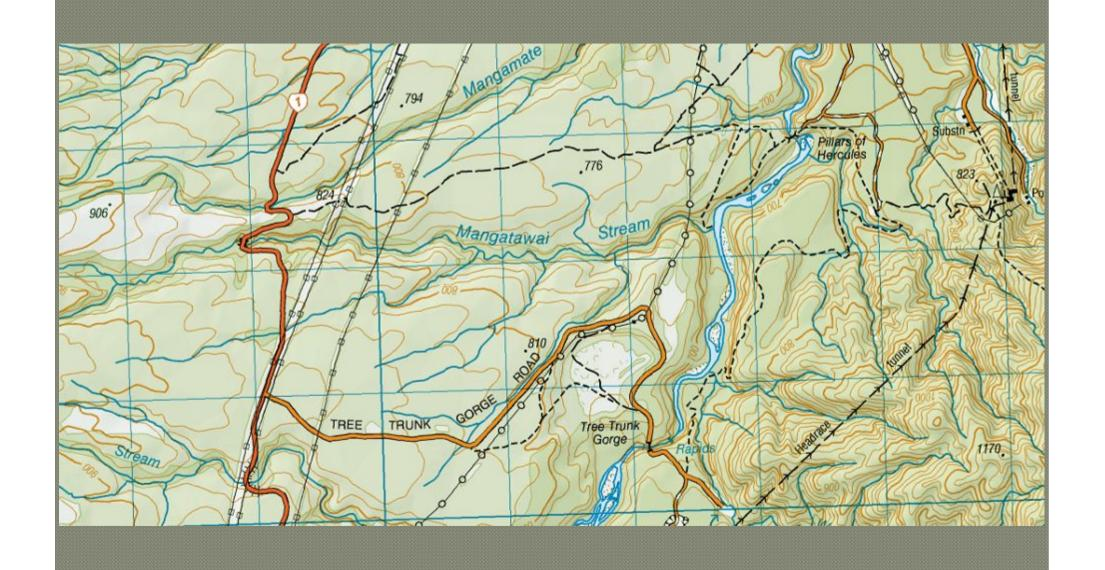
- Kia ora (hello)
- Ko Erbeskopf te maunga (mountain)
- Ko Nahe te awa (river)
- Ko Air NZ te waka (arrival)
- Ko Tiamana te iwi (home country)
- Ko Hunsrueck te hapu (home region)
- Ko Birkenfeld te kainga (home town)
- Ko Helmut toku papa (father)
- Ko Inge toku mama (mother)
- Ko Uwe toku tuakana (older brother)
- Ko Peter ahau (ahau = I am)

Operation Mangatawai 13 August – 09 September 2017


Please respect: PCA, Coroner Inquest Pending







Subalpine scrub



Subalpine Scrub



SAROP MANGATAWAI

- Search for two men in their twenties.
- Stolen car pursued along Desert Road SH 1.
- Car abandoned 300 metres along a track near the end of Tree Trunk Gorge Road.
- Fled on foot into bush where they spent the night lost on Saturday 12 August.

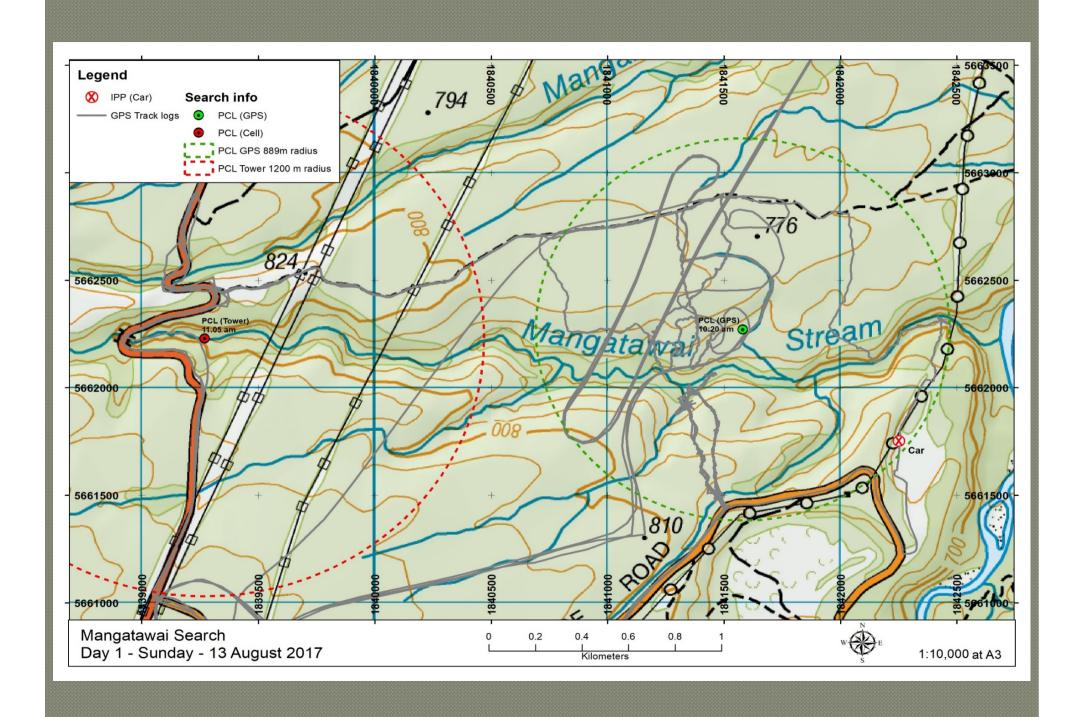
Day 1 – Sunday 13 August 2017

Police receive 3 emergency calls from both men.

Probable Caller Location (PCL) established a

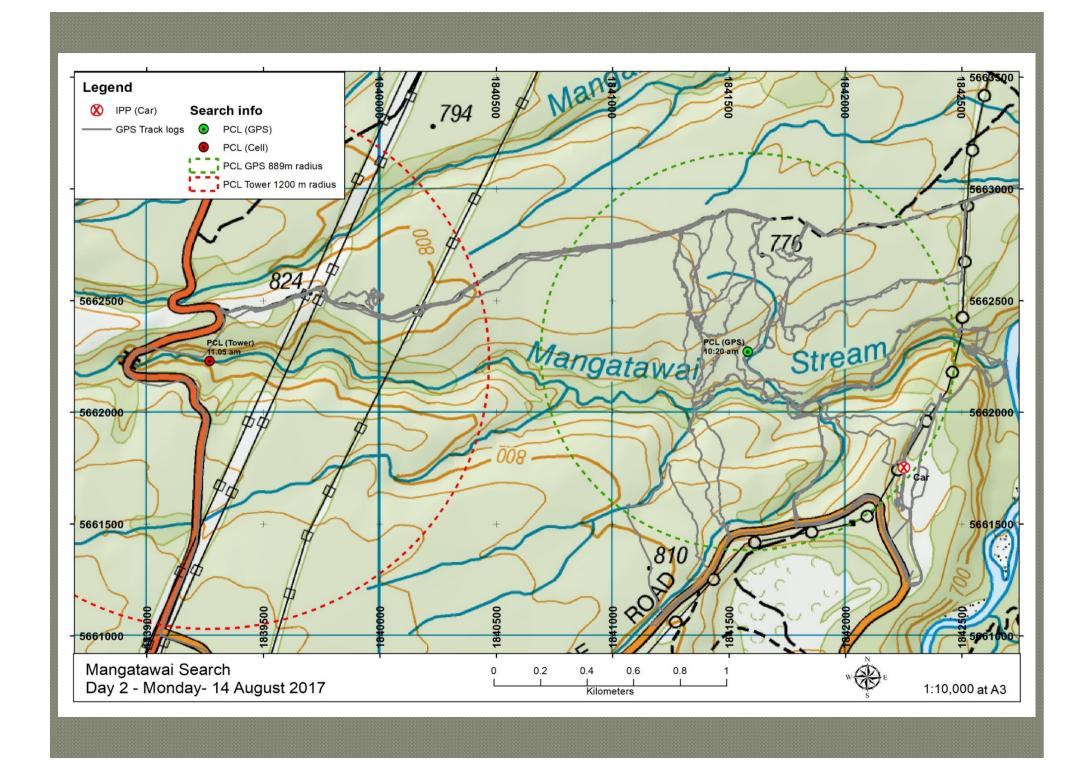
priority search area.

- 2 Police SAR teams deployed by helicopter, later joined by Police SAR dog and handler, voices were heard near PCL.
- Aerial search with Infrared Camera after dark, possible sighting / established a position of interest. → Team of 7 Police SAR personnel and dog were tasked to investigate.
- Family Liaison appointed.



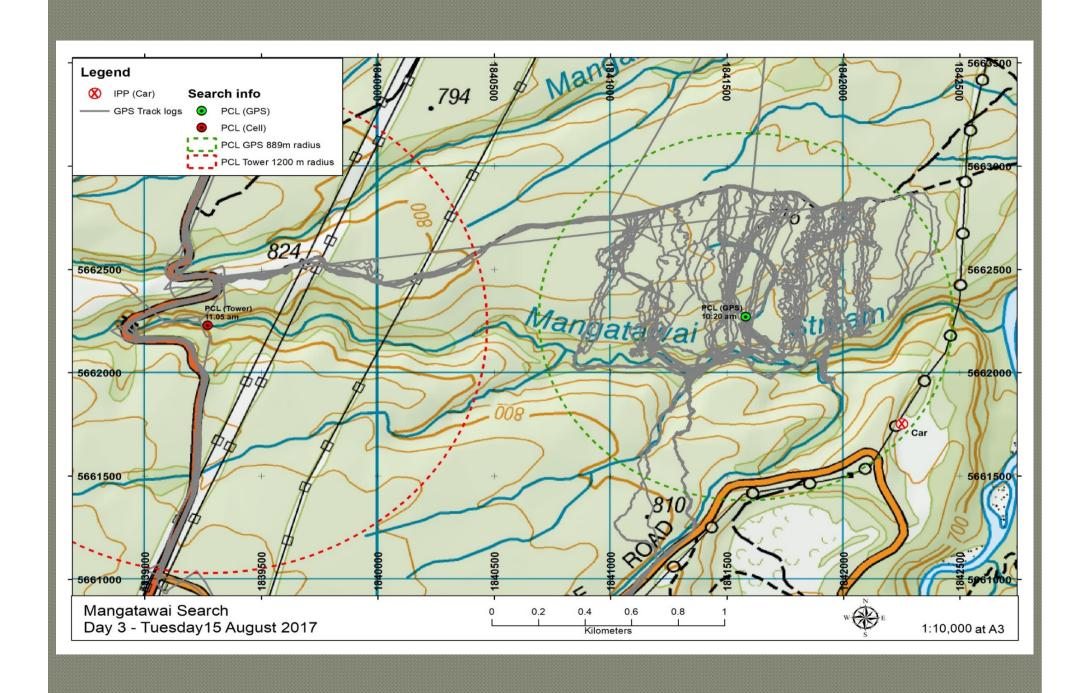
Day 2 – Monday 14 August 2017


- Incident Control Point (ICP) established at Taupo Police Station and a Forward Base at Turangi Police Station.
- 5 Police SAR Teams with 2 dogs deployed.
- One "experienced" LandSAR team deployed.
- Location of car confirmed.
- Fire site found with discarded clothing, meth pipe and lighter.
- Red glove found several metres away from fire; shoe, singlet and t-shirt found 300m northeast.



Day 3 – Tuesday 15 August 2017

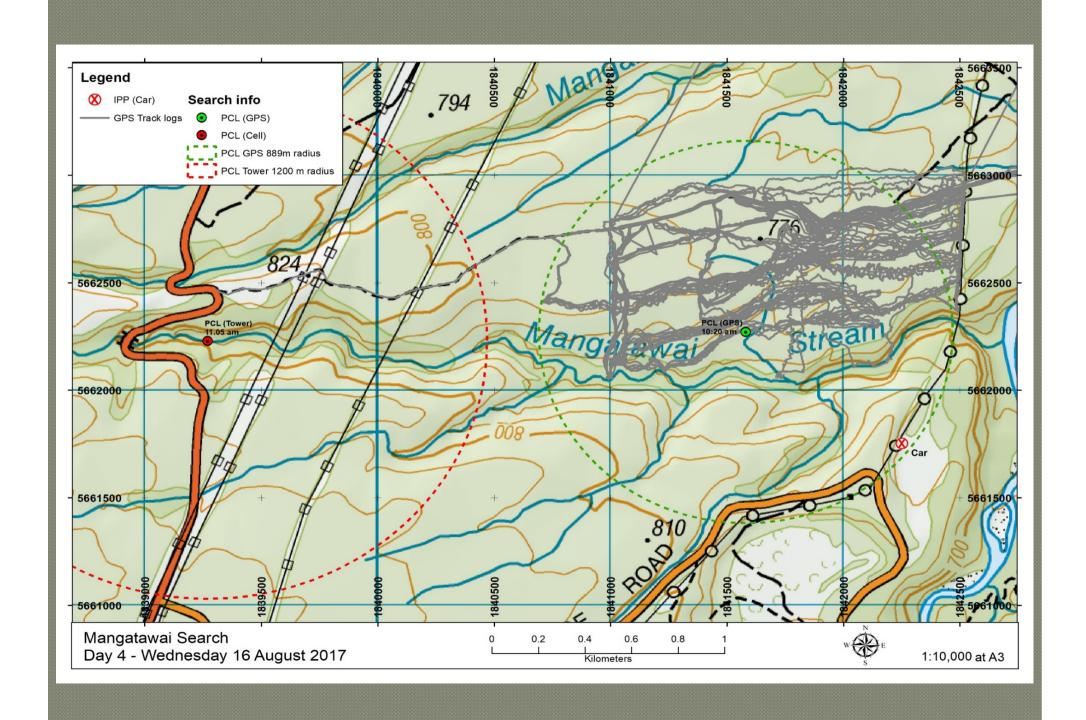
- Briefing at Taupo Police Station at 0800, briefing at Turangi Police Station at 1000, and Whanau briefing at 1100 at Turangi Police Station.
- Search continues with 11 LandSAR Teams deployed with several Police SAR staff amongst them.
- Mobile phone pouch found northwest of fire site.
- Second fire site found 80m east of the first socks, gas canister and aluminium can discarded nearby. Coca cola bottle found northeast.
- Clothing identified by Whanau (family).





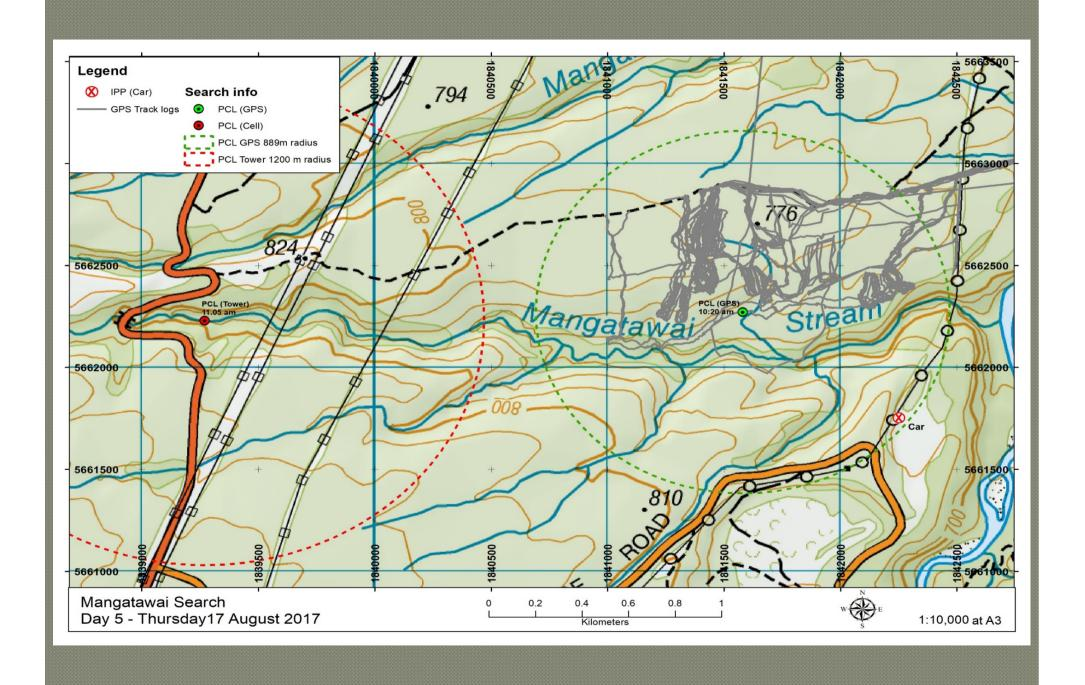
Day 4 – Wednesday 16 August 2017

- Briefing process same as on Day 3.
- 12 LandSAR Teams deployed (including search dog, several Police staff and 11 NZ Defence Force personnel).
- Items collected from first fire site.
- Lots of rubbish found left by Whanau (family) and associates on previous day.
- Cell phone found.



Day 5 – Thursday 17 August 2017

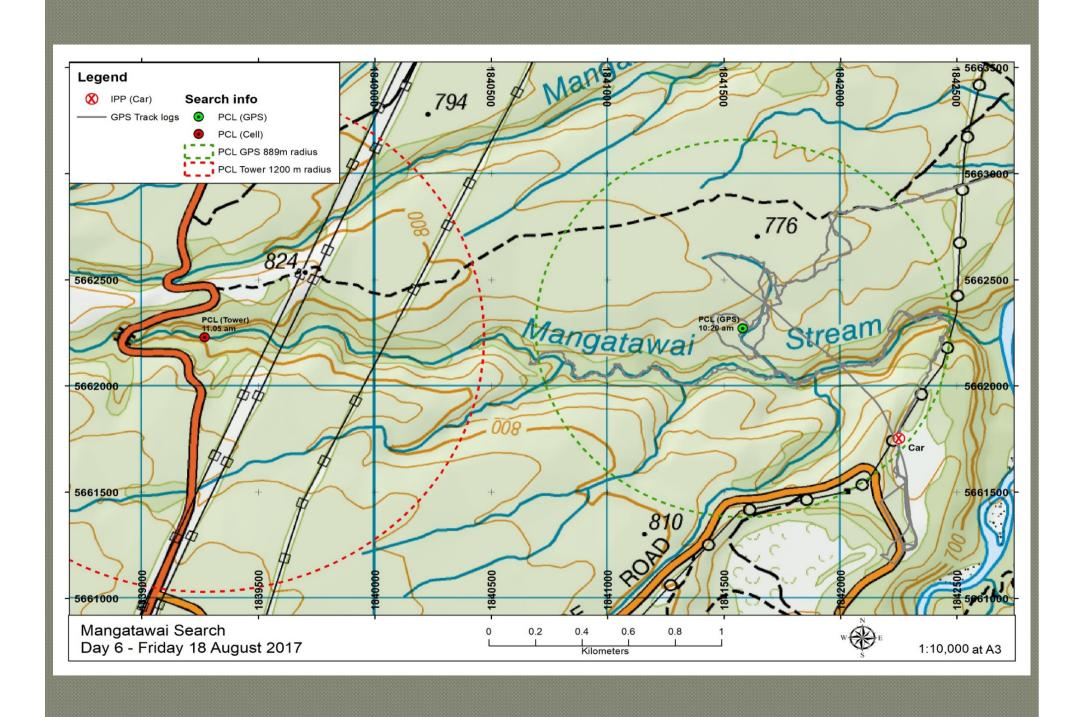
- Briefings at same places as on previous days.
- 6 LandSAR teams deployed with Police staff and 13 NZDF personnel.
- Boot print, muesli wrapper and Leki walking pole found.
- No fresh clues.



Day 6 – Friday 18 August 2017

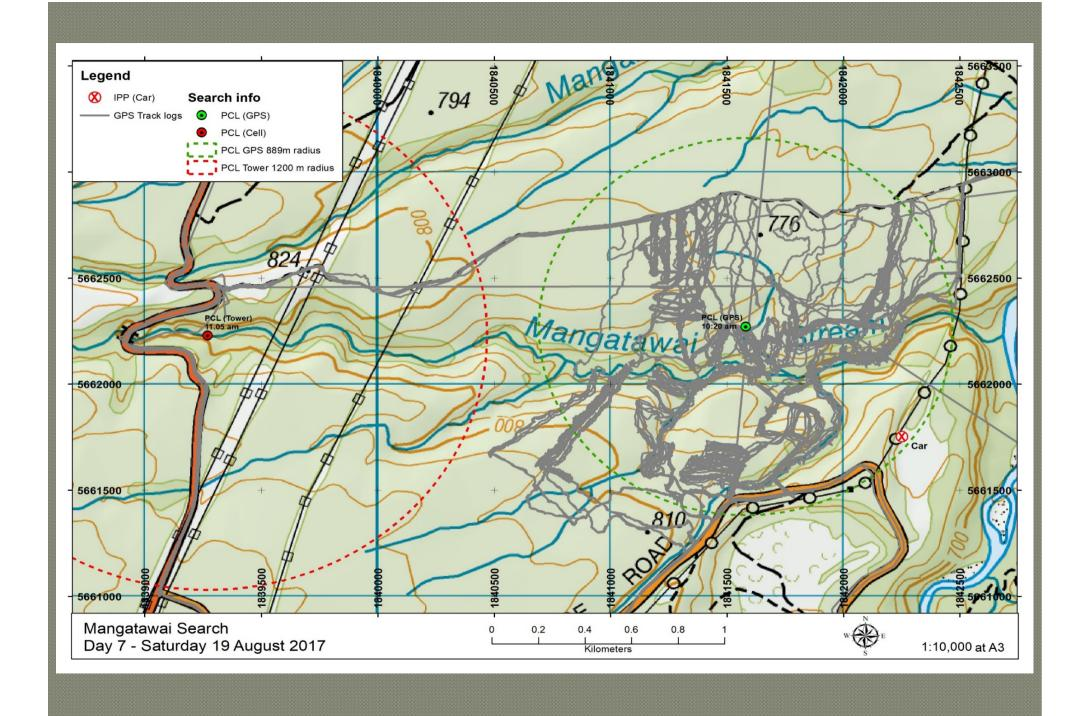
- 4 divers from Police National Dive Squad deployed by helicopter to search Mangatawai Stream and northern tributary. Accompanied by Police SAR personnel.
- Major Charmaine Tate from NZ Defence Forces joins Incident Management Team for the day. Advice received on survivability and likely capabilities.
- Divers find a pair of white gumboots and pants with debit card in pocket.
- One LandSAR team deployed to place care package at fire site.
- Voices heard from Whanau in search area.





Day 7 – Saturday 19 August 2017

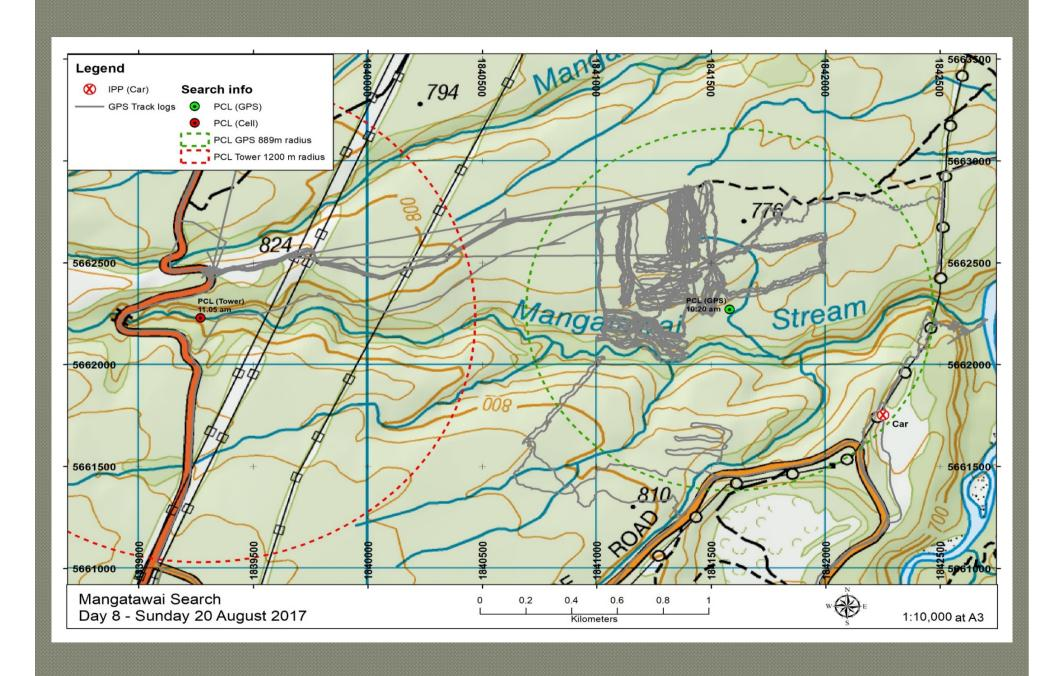
- Briefing again at Taupo Police Station at 0800 and Turangi at 1000.
- 16 LandSAR teams with Police deployed.
- Total 101 people on SAROP 83 in field.
- Volunteers and Police from afar afield as Auckland, Wellington, Gisborne, Hawkes Bay, Waikato, Horowhenua, Manawatu, Ruapehu, Waikato, Bay of Plenty and Whanganui.
- Radio Scanner found near cell phone location.
- Divers search Mangatawai Stream below waterfall.



Day 8 – Sunday 20 August 2017

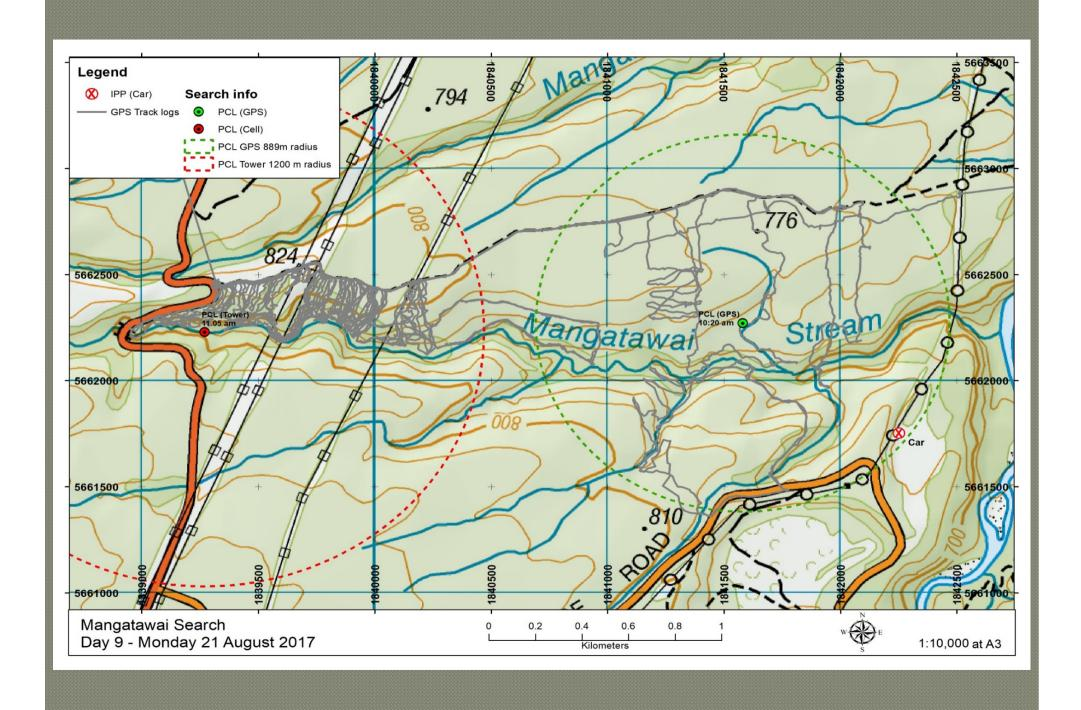
- Briefing at Taupo Police Station at 0700.
- 9 LandSAR Teams and Police deployed. 48 in field and 16 in management team.
- Panadol packet found in bush south of Mangatawai Stream.
- No fresh clues.
- Existence of second PCL near Desert Road recognised by IMT.





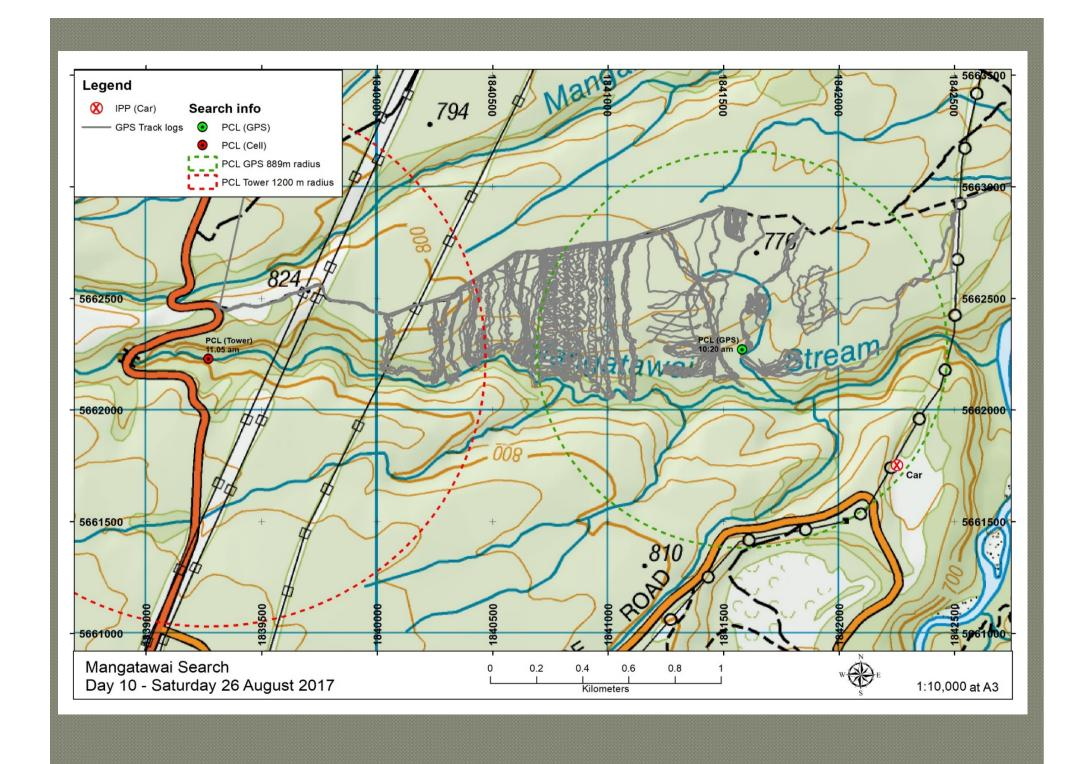
Day 9 - Monday 21 August 2017

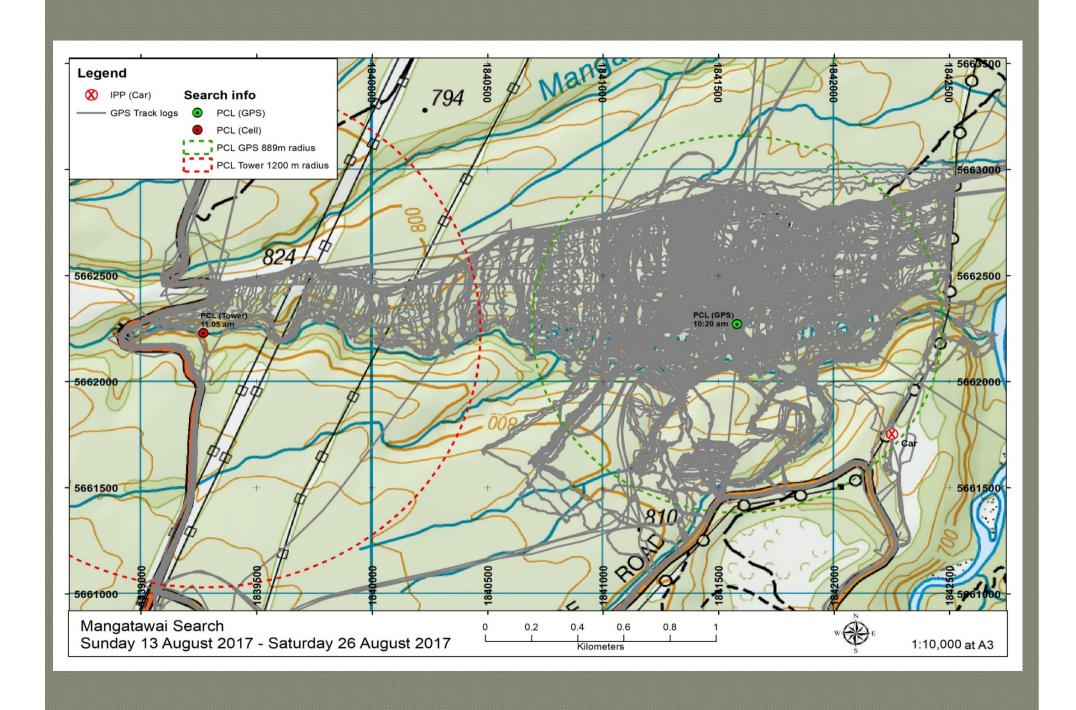
- 2 LandSAR Teams deployed in proximity of Mangatawai Stream downstream from Desert Road and around Pylons.
- One Police SAR dog and handler and Police SAR person deployed in similar area.
- No fresh clues discovered.
- Technical advice from PNHQ sought on PCL characteristics.

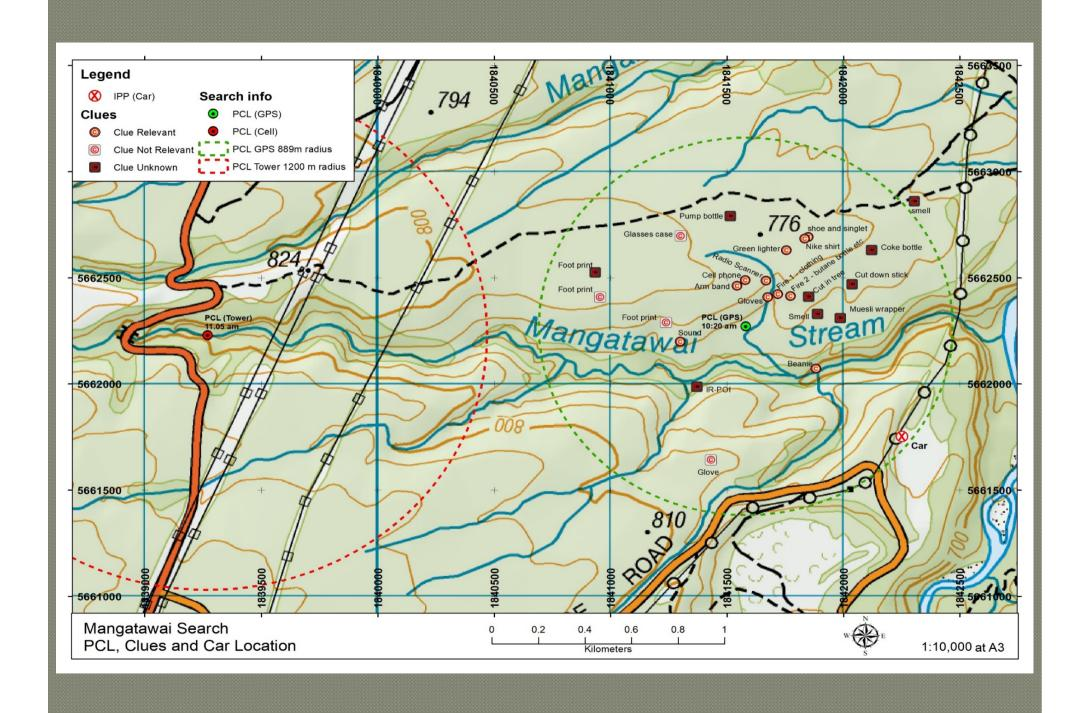


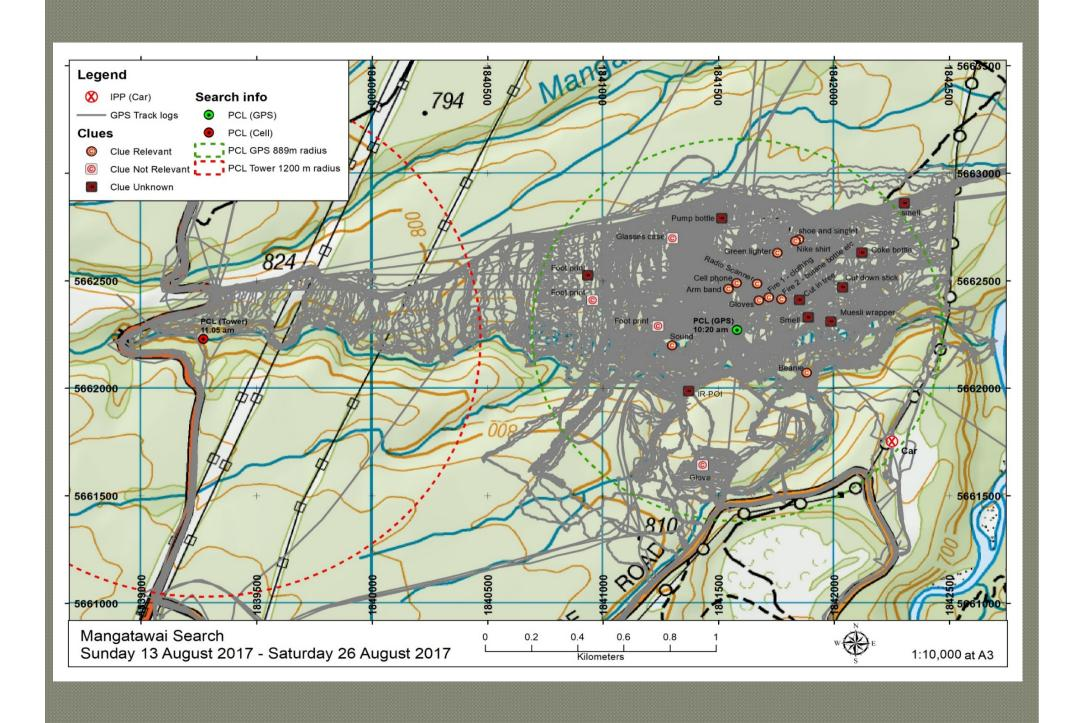
Day 10 – Saturday 26 August 2017

- Briefing at Taupo Station at 0730 and Turangi at 0830
- Karakia at Turangi at 0900
- Rahui explained by Ngati Tuwharetoa
- Search of area between Pylons and first PCL
- No fresh clues found







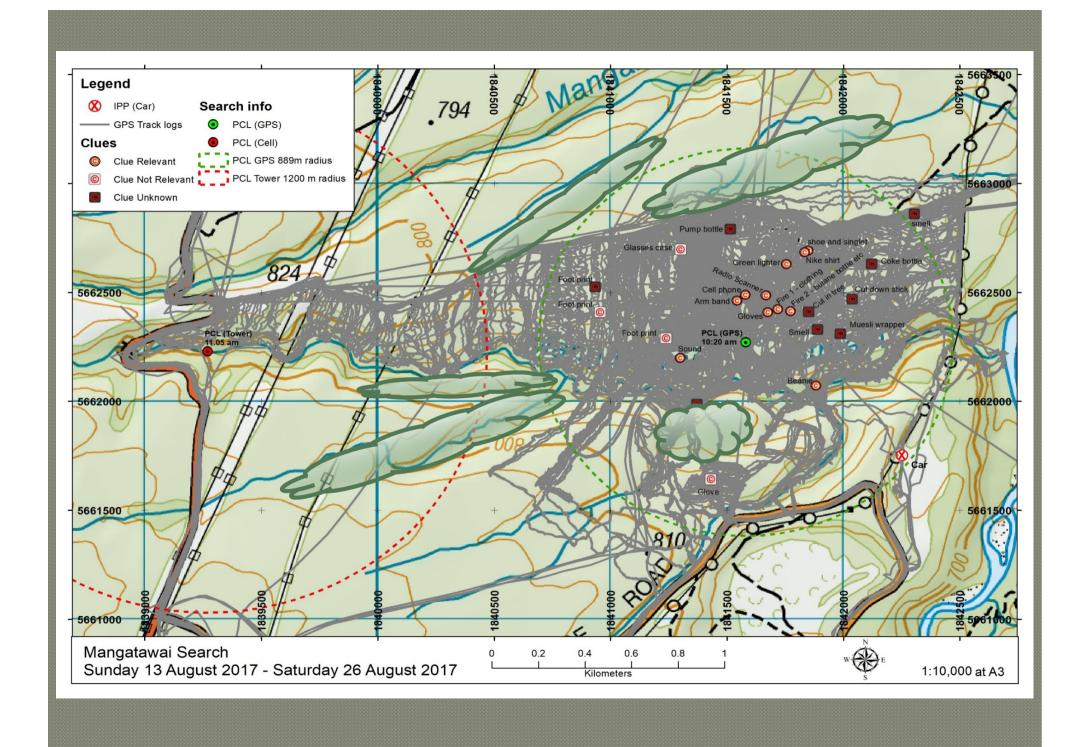


Day 11 & 12 - Monday 28 August 2017, Tuesday 29 August 2017

- 3 Police Victim Recovery dogs deployed in high probability areas for next 2 days.
- Nothing of interest found.
- Family and Iwi liaison continues.
- Planning and Intelligence continues.

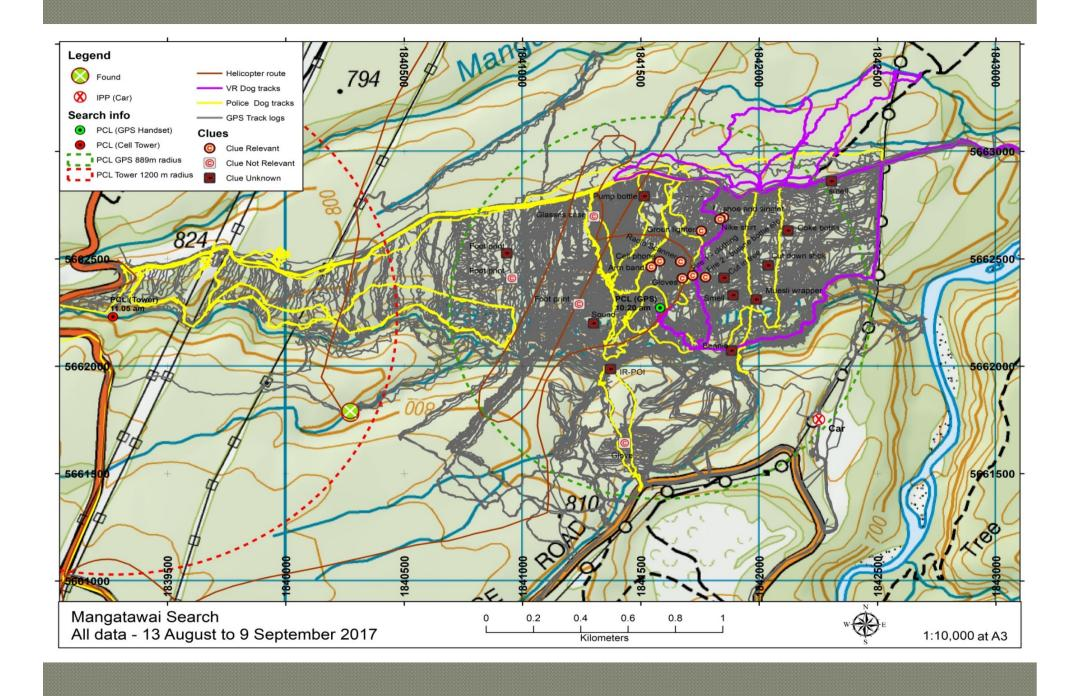
Day 13 – 08 September 2017

- One Police team search tributary north of MTB track near pillars.
- Planning for search of remaining tributaries next day.



Day 14 – 09 September 2017

- 3 Police and LandSAR teams search tributaries at western end of search area and area of interest to south of Mangatawai.
- Bodies of the missing men found in south western tributary of Mangatawai Stream. One man was in the stream, the other man was 20 metres away in the bush.
- Approximately 1.5 Km from original PCL.



Teamwork

- LandSAR NZ volunteers from all over the North Island.
- NZ Police (SAR management, field and family liaison).
- NZ Defence Forces helping out.
- Ngati Tuwharetoa very important support role with community and family liaison, spiritual and mental well-being of family, whanau, community and the searchers.

Iwi Relationships

- Kaitiaki Guardianship of the land
- Rahui / Tapu restricting access, provide time to heal and recover; blessing missing men, their families and the searchers (no female searchers during Rahui / Tapu)
- Whaka Noa lifting the Tapu / Rahui
- Tangata Whenua people of the land and a locality, people of a tribe
- Marae meeting house with carvings used for tribal events

Opportunities for improvements – my opinion

- GPS use during SAROP (data lost)
- Mobile phone forensics (legal aspects)
- Search linear features (cover the basics)
- Lost person behaviour (LPB) "on the run".
- Don't plan alone (refresh the collective thinking)
- Think simple (back to basics LPB)
- Consider survivability (those guys would have been moving initially to get out)
- Different outcome???

I like to thank Dave Comber for his support.

Thank you very much for listening to my presentation.

Tena Koutou, Tena Koutou, Tena Koutou Katoa



Are there any questions?



Peter Zimmer
Group Support Officer
LandSAR NZ

peter.zimmer@landsar.org.nz

+64 27 479 1926

www.landsar.org.nz



